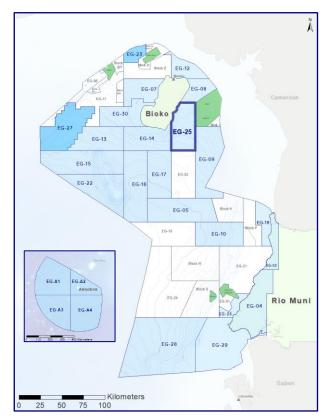
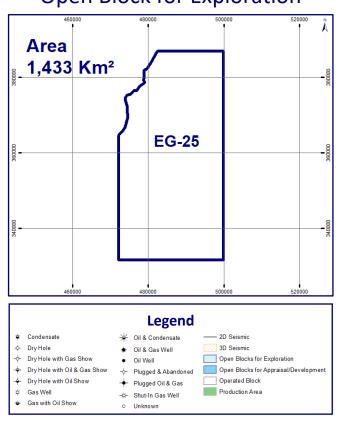


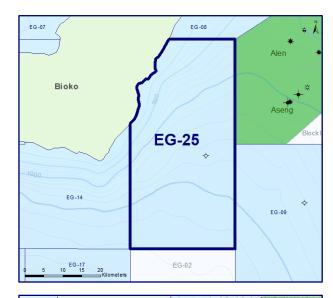
### **EG-25**

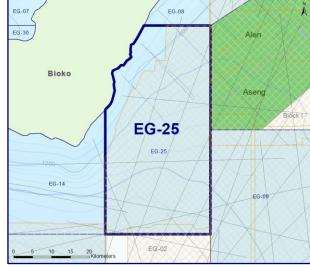
# THE CAUDINGS FOR THE STATE OF T

### Open Block for Exploration









#### **3D Seismic**

1 Available Area

Total Area = 1,732 Km<sup>2</sup>

#### **2D Seismic**

14 Available Lines

Total Length = 417 Km

#### Wells

1 Wells Drilled

X-1

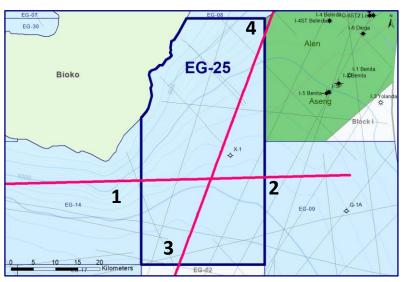


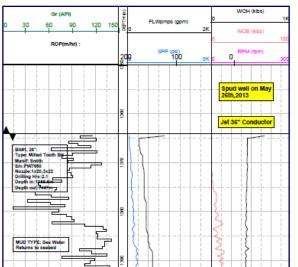



## **EG-25**


# TOWNER ECUATORIA

## 2D Seismic & Well Log














## **EG-25**

## COUNTER ECUATORIA

### 3D Seismic

1 2 -2.500
-3.000
-4.500
-5.500
-5.500



### **3D Survey Info**

Survey Name: Block X

Year: 2011

**Area:** 1,732 Km<sup>2</sup>

**Operator**: Starc

Data Type: Full Stack Migration

**Recorded by:** TGS

**Recorded Date: 2008** 

**Processed:** TGS-NOPEC

**Processing:** Migration/Angle Stacks

